Beaufort County Public Works Stormwater Infrastructure

Project Summary

**Project Summary:** St. Helena Island Vacuum Truck - James D. Washington Road, Shed Road, St. Helena Island Ball Park, Simmons Road, Levant Byas Road, Ashton Drive, Jonathan Francis Sr Road, Mattis Drive, Fripp Point Road, Coffin Bluff, Chisholm Road, David Green Road, Jenkins Port Road, Capers Island Circle and Shiney Road

## Narrative Description of Project:

Project improved 708 L.F. of drainage system. Cleaned out (27) catch basins. Jetted (3) access pipes, (14) crossline pipes, (23) driveway pipes and 708 L.F. of roadside pipe.

2015-309 / St. Helena Island Vacuum Truck	Labor Hours	Labor Cost	Equipment Cost	Material Cost	Contractor Cost	Indirect Labor	Total Cost
AUDIT / Audit Project	1.5	\$30.69	\$0.00	\$0.00	\$0.00	\$19.85	\$50.54
CBCO / Catch basin - clean out	74.0	\$1,653.01	\$819.92	\$252.15	\$0.00	\$1,106.67	\$3,831.75
CLPJT / Crossline Pipe - Jetted	14.0	\$329.15	\$265.92	\$69.39	\$0.00	\$224.52	\$888.98
DPJT / Driveway Pipe - Jetted	40.0	\$893.52	\$443.20	\$173.09	\$0.00	\$598.20	\$2,108.01
PP / Project Preparation	6.0	\$134.03	\$66.48	\$36.30	\$0.00	\$89.73	\$326.54
PRRECON / Project Reconnaissance	16.0	\$357.41	\$177.28	\$32.88	\$0.00	\$239.28	\$806.84
RSPJ / Roadside Pipe - Jetted	16.0	\$357.41	\$177.28	\$41.88	\$0.00	\$239.28	\$815.85
2015-309 / St. Helena Island Vacuum Truck	167.5	\$3,755.22	\$1,950.08	\$605.68	\$0.00	\$2,517.52	\$8,828.50
Sub Total							
Grand Total	167.5	\$3,755.22	\$1,950.08	\$605.68	\$0.00	\$2,517.52	\$8,828.50

Before







After



Completion: Dec-14

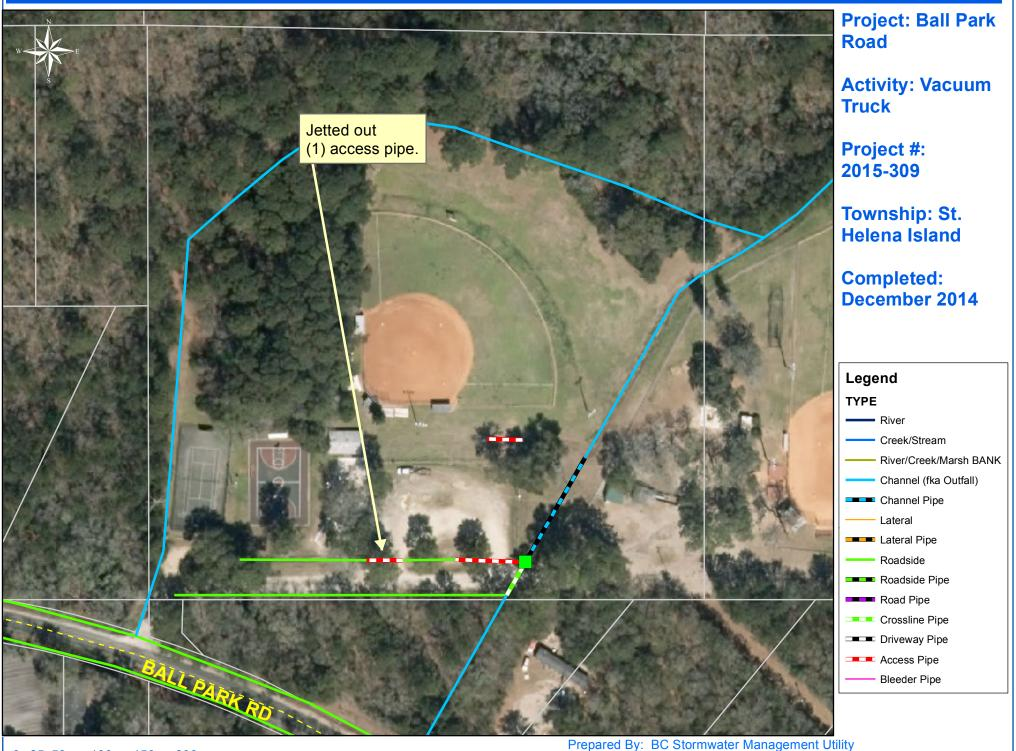
Activity: Routine/Preventive Maintenance



0 20 40 80 120 160 Feet

1 inch = 86 feet

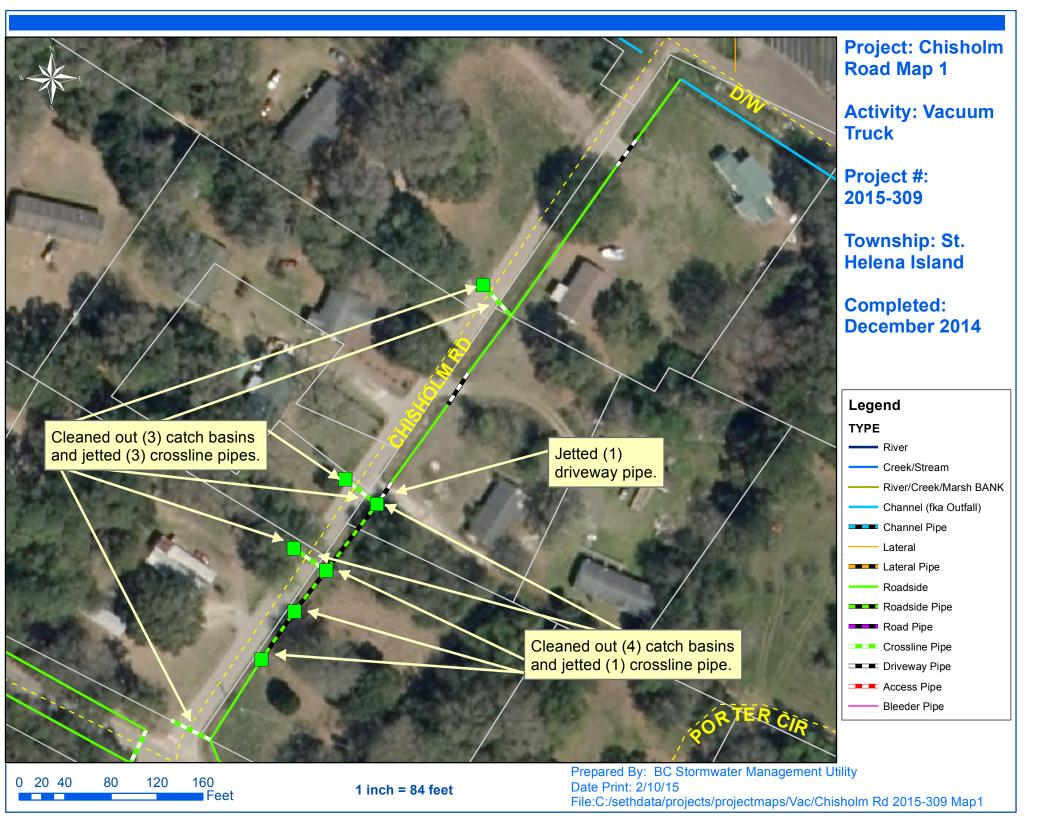
Prepared By: BC Stormwater Management Utility Date Print: 2/5/15 File:C:/sethdata/projects/projectmaps/Vac/Ashton Dr 2015-309

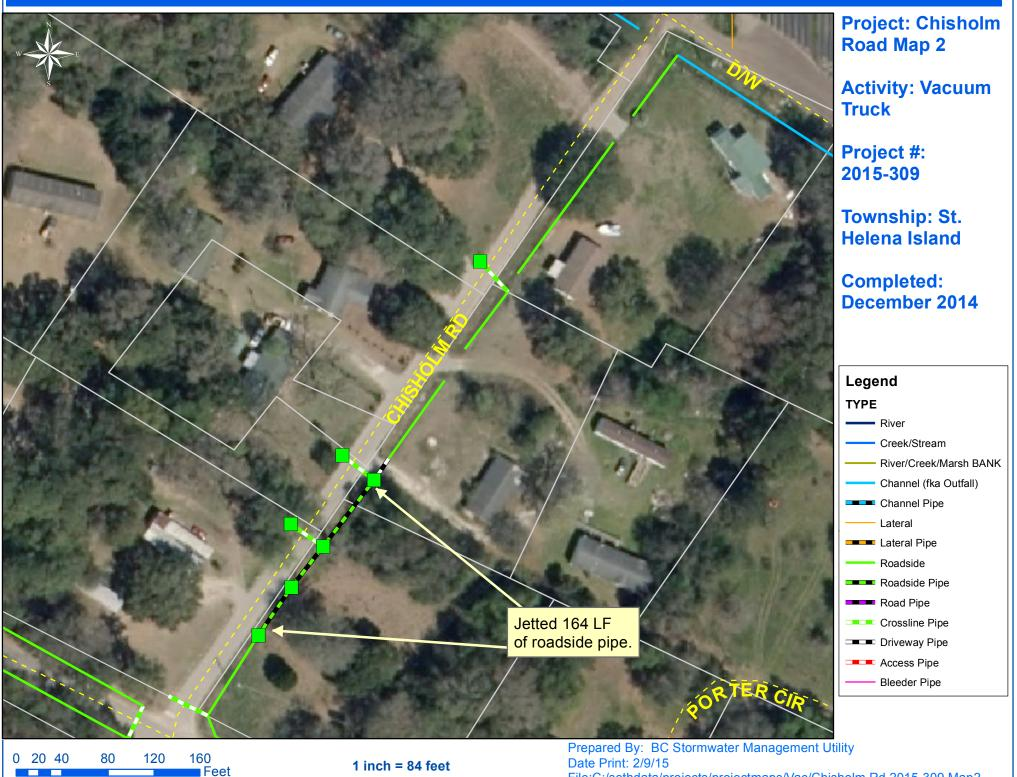


0 25 50 100 150 200 Feet

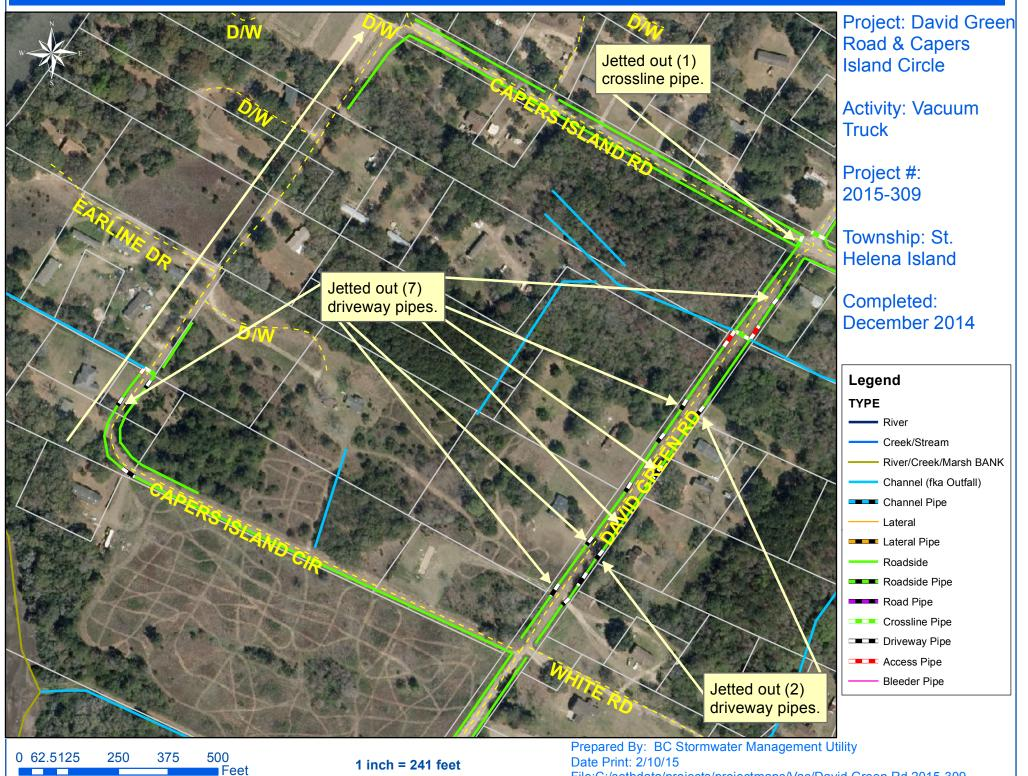
1 inch = 113 feet

Prepared By: BC Stormwater Management Utility Date Print: 2/10/15 File:C:/sethdata/projects/projectmaps/Vac/Ball Park Rd 2015-309

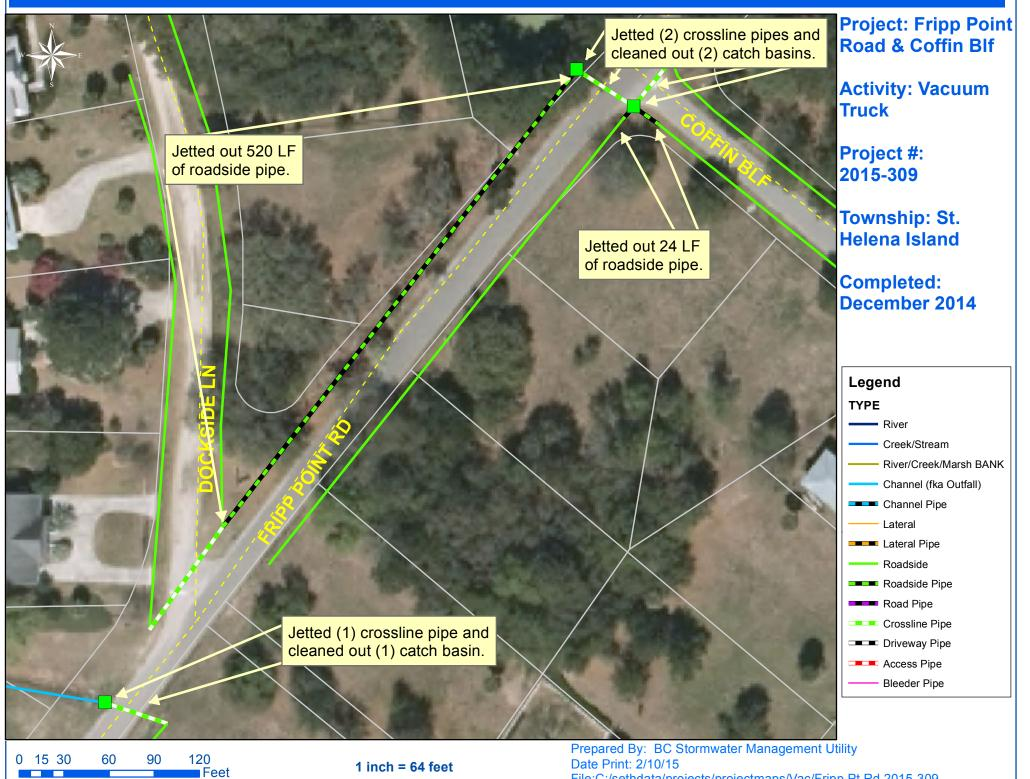




File:C:/sethdata/projects/projectmaps/Vac/Chisholm Rd 2015-309 Map2

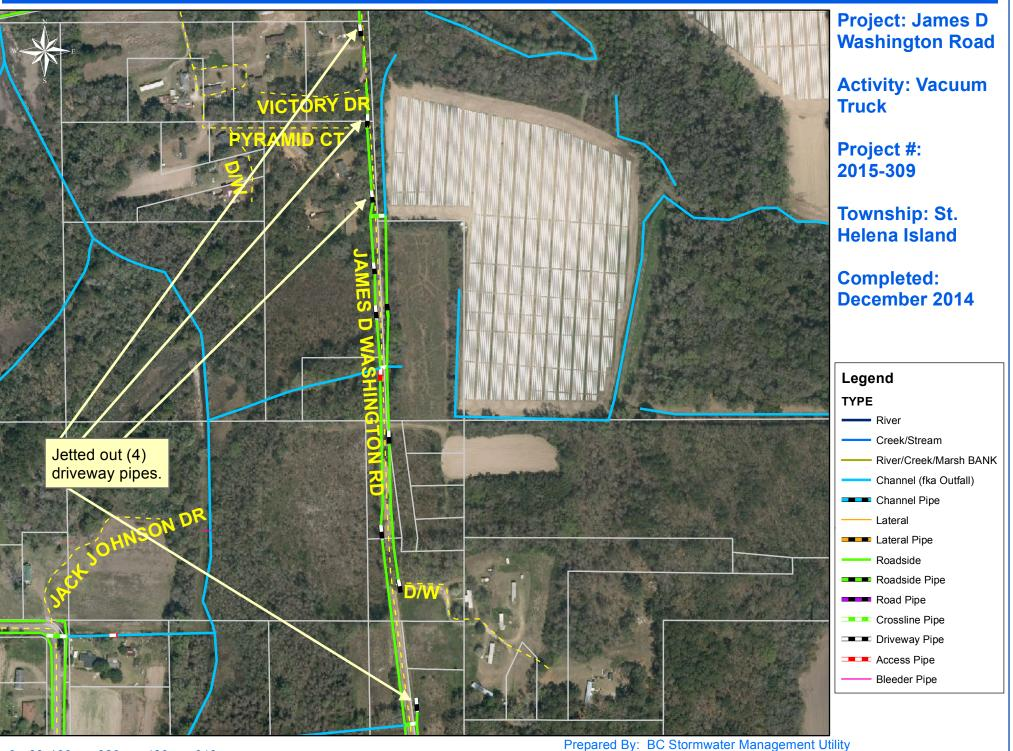


File:C:/sethdata/projects/projectmaps/Vac/David Green Rd 2015-309



1 inch = 64 feet

Date Print: 2/10/15 File:C:/sethdata/projects/projectmaps/Vac/Fripp Pt Rd 2015-309

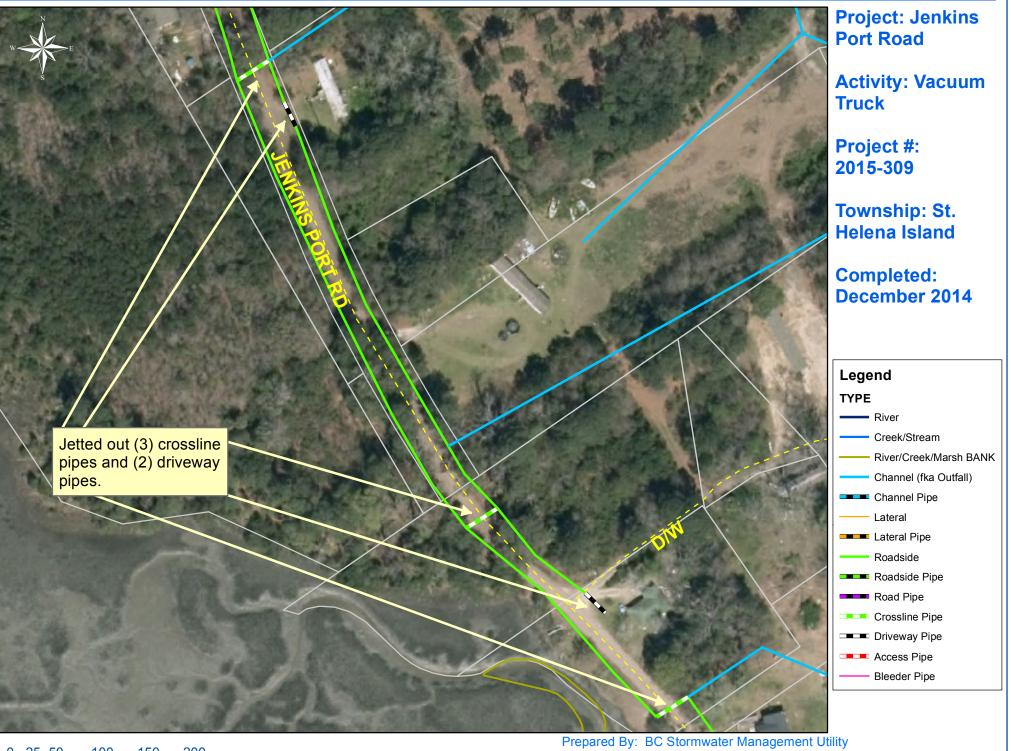


480 80 160 320 640 Feet 

0

1 inch = 317 feet

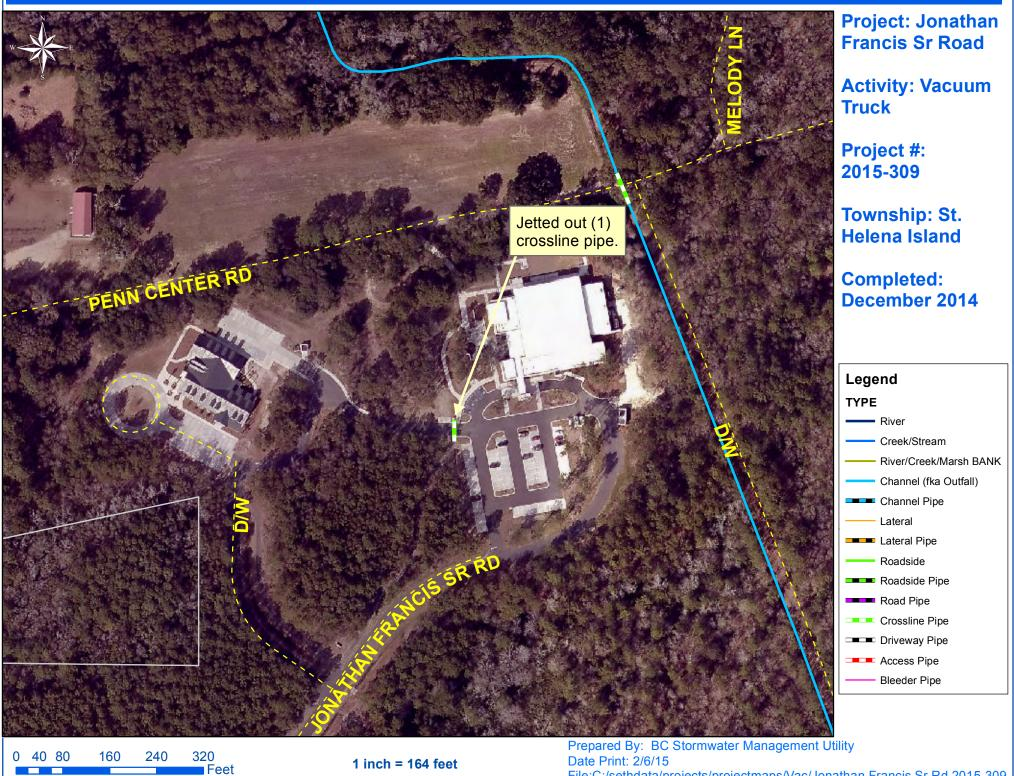
Date Print: 2/6/15 File:C:/sethdata/projects/projectmaps/Vac/James D Washington Rd 2015-309



0 25 50 100 150 200 Feet

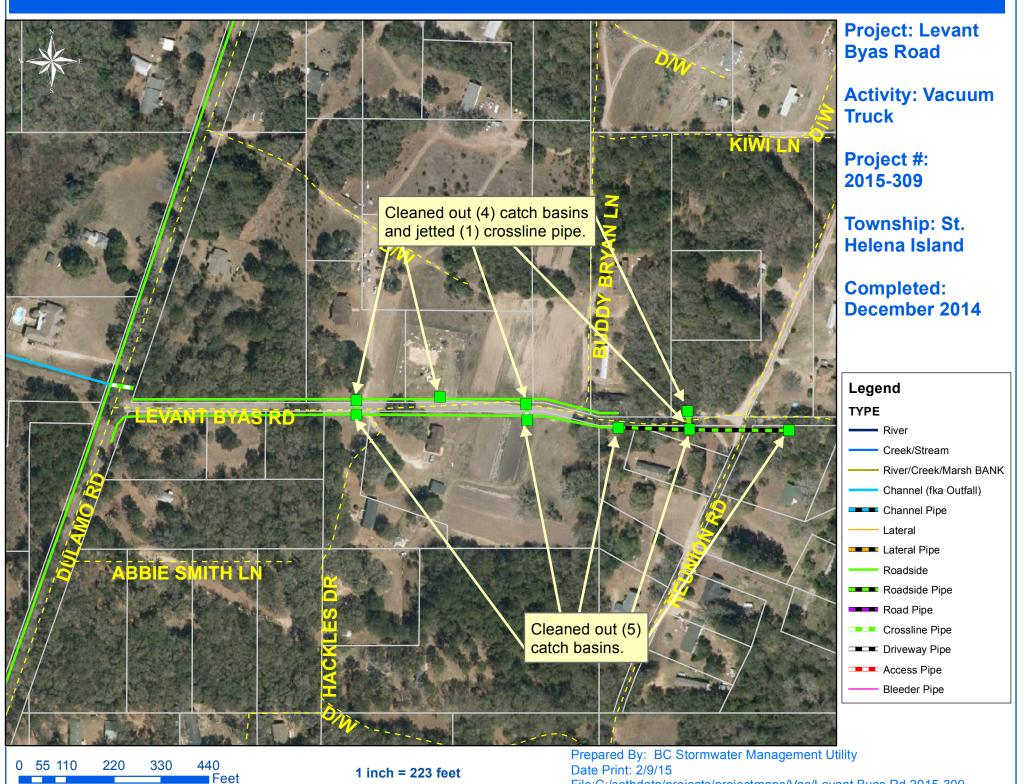
1 inch = 104 feet

Date Print: 2/6/15 File:C:/sethdata/projects/projectmaps/Vac/Jenkins Port Rd 2015-309

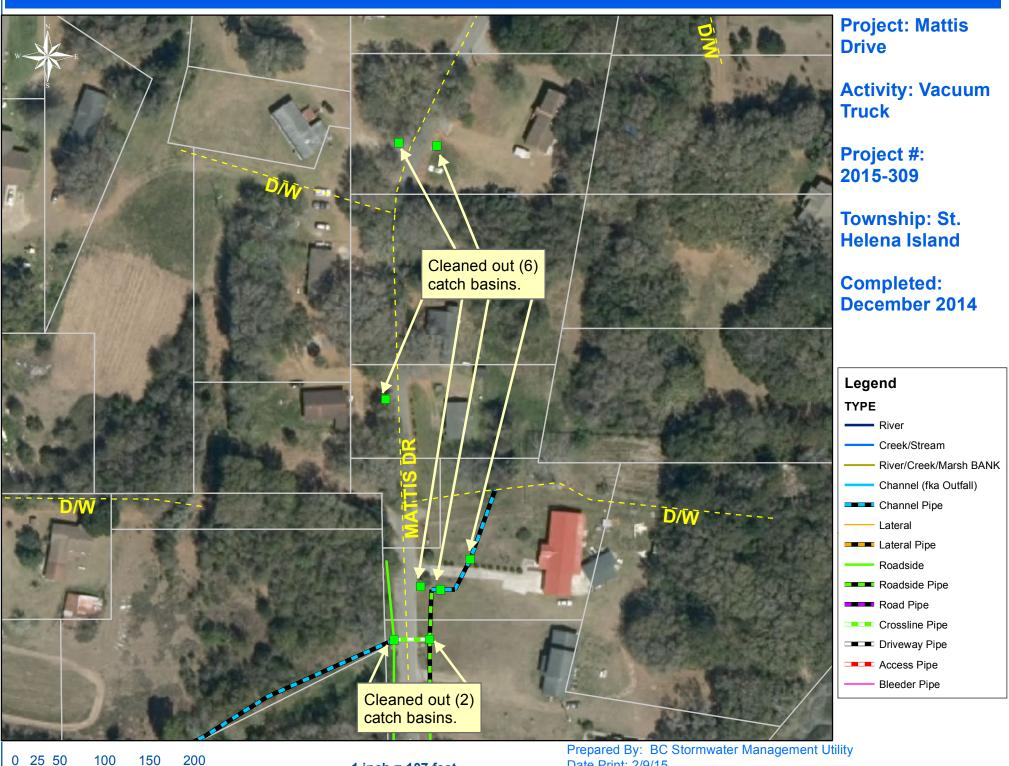


1 inch = 164 feet

Date Print: 2/6/15 File:C:/sethdata/projects/projectmaps/Vac/Jonathan Francis Sr Rd 2015-309



File:C:/sethdata/projects/projectmaps/Vac/Levant Byas Rd 2015-309



200 100 150 Feet

1 inch = 107 feet

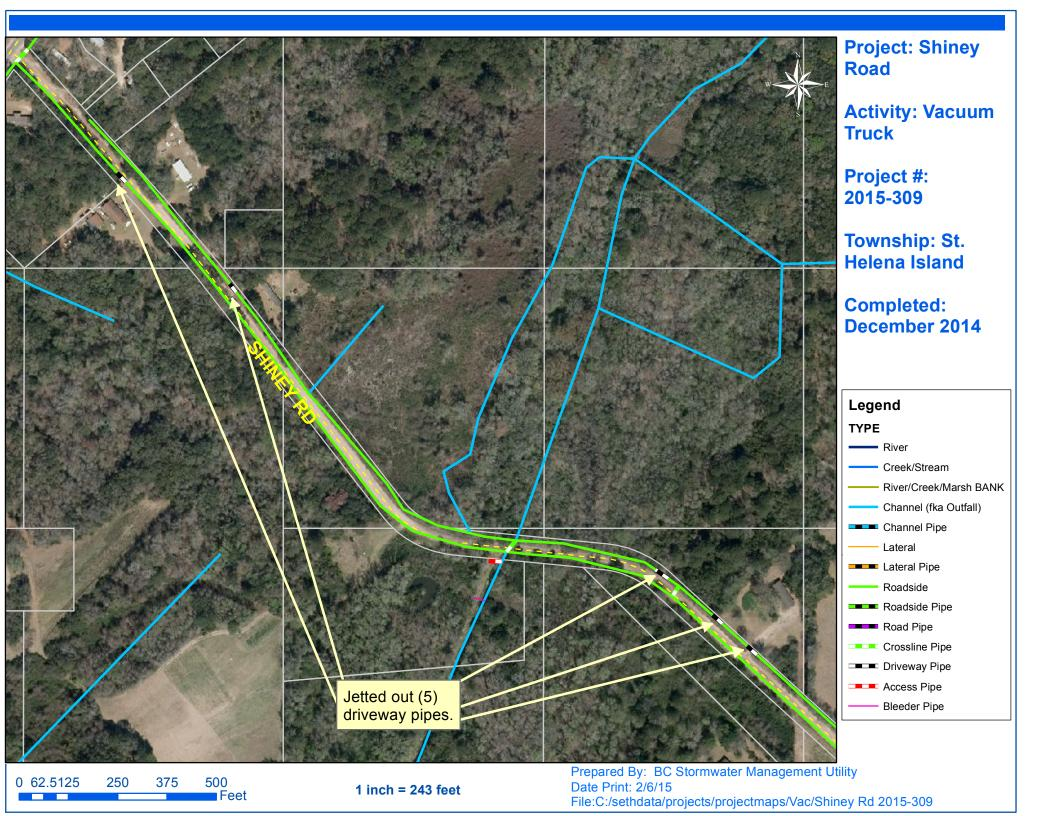
Date Print: 2/9/15 File:C:/sethdata/projects/projectmaps/Vac/Mattis Dr 2015-309

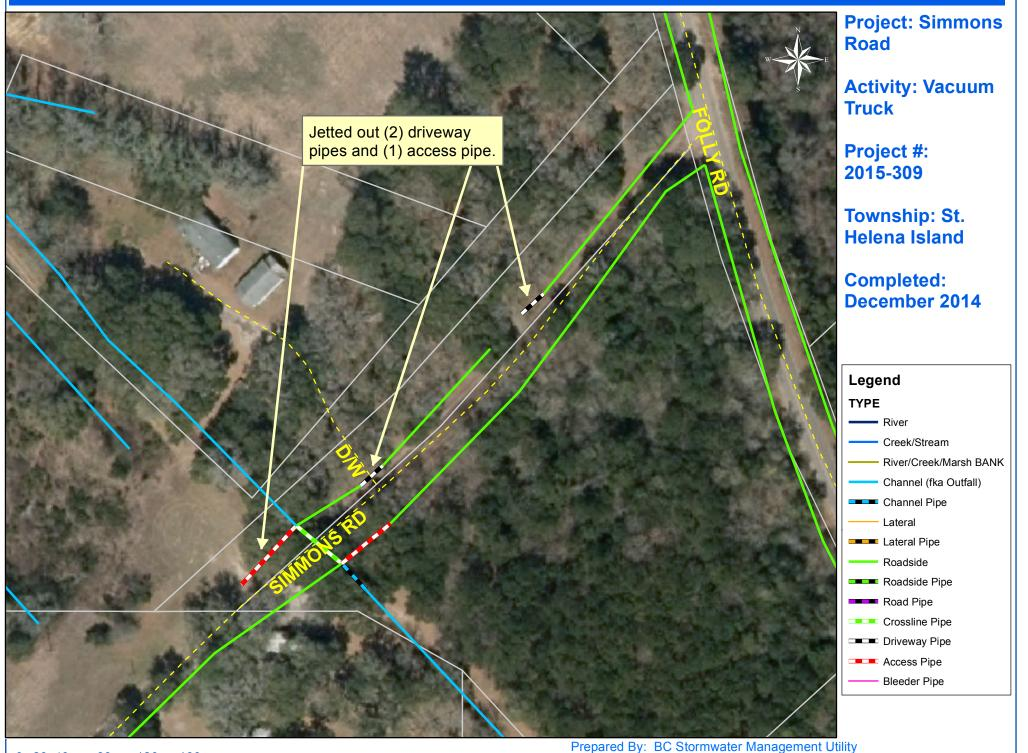


1 inch = 156 feet

Feet

Date Print: 2/6/15 File:C:/sethdata/projects/projectmaps/Vac/Shed Rd 2015-309





0 20 40 80 120 160 Feet

1 inch = 90 feet

Date Print: 2/10/15 File:C:/sethdata/projects/projectmaps/Vac/Simmons Rd 2015-309